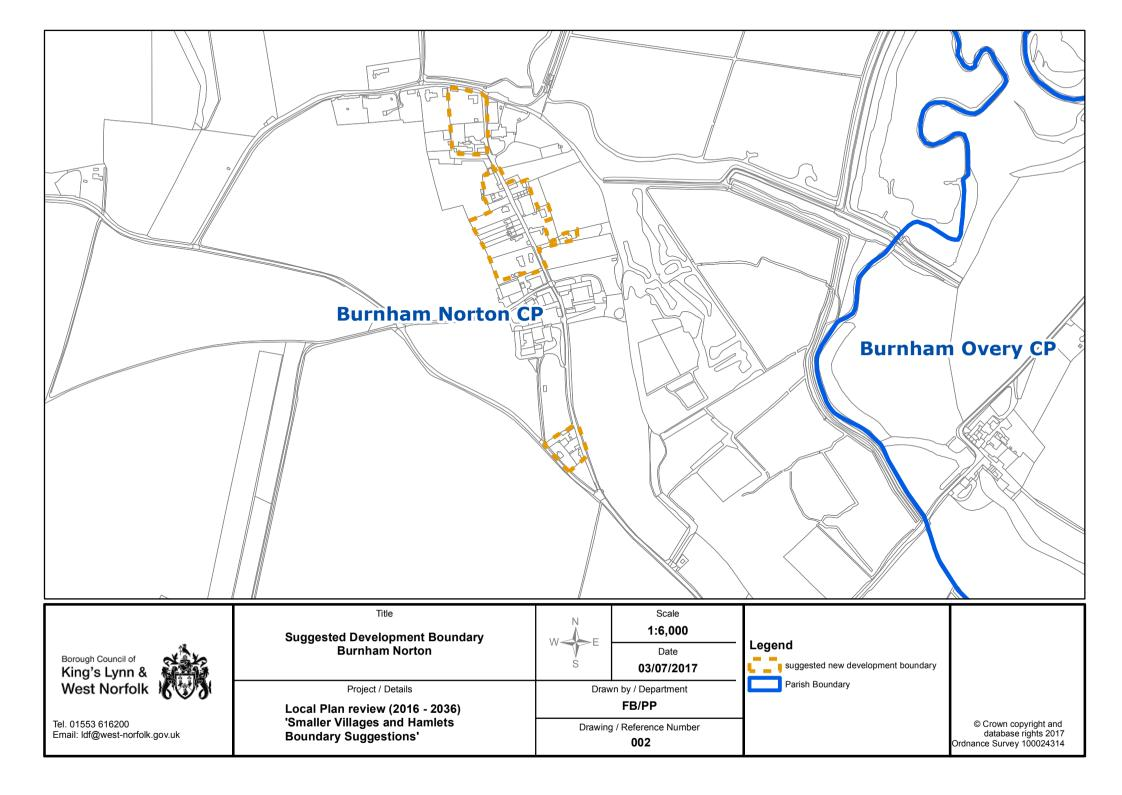


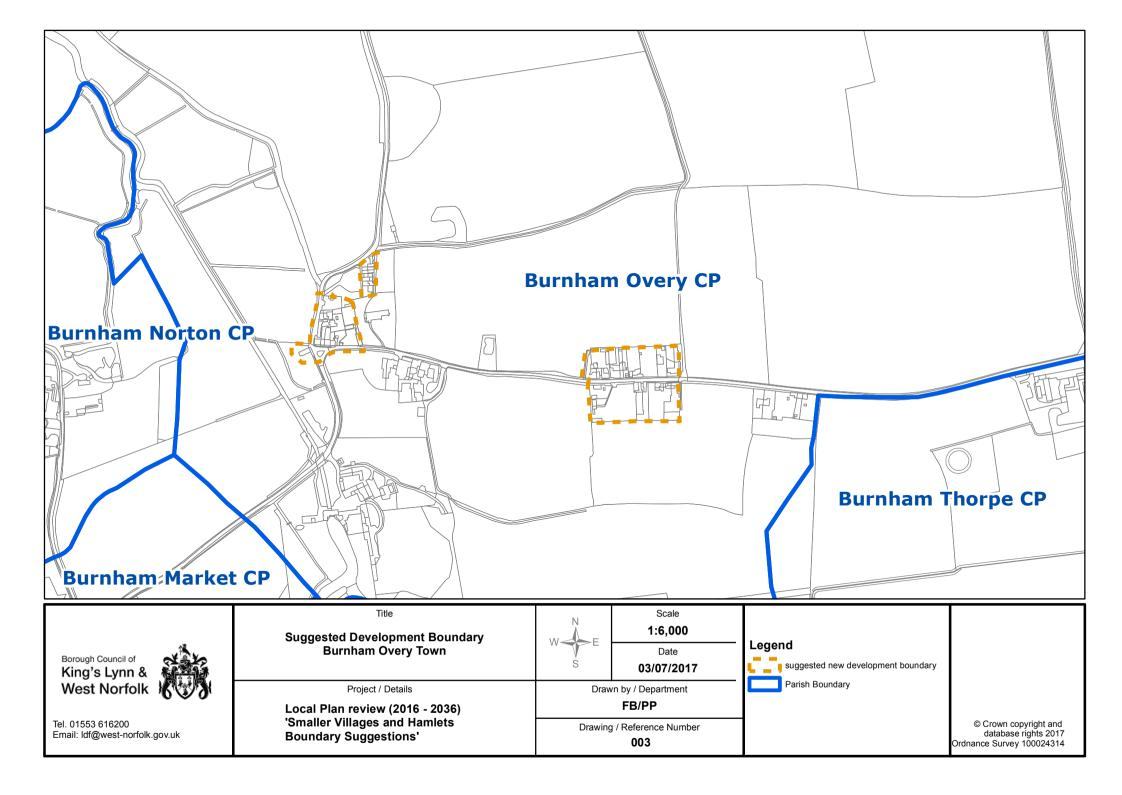
Drawing / Reference Number

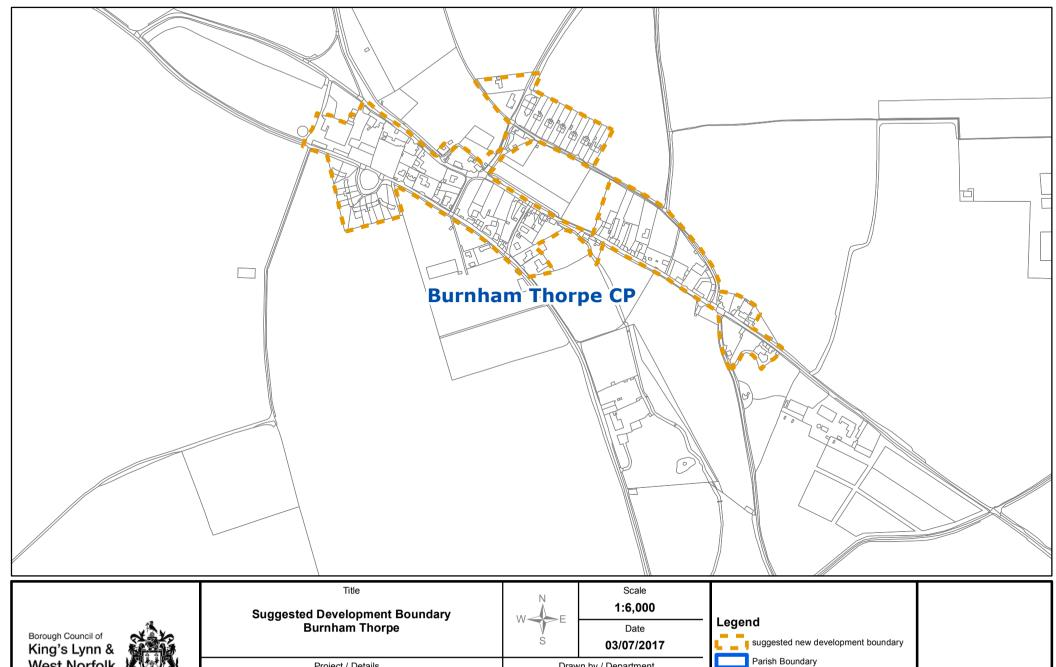
001

Tel. 01553 616200 Email: ldf@west-norfolk.gov.uk

Boundary Suggestions'







West Norfolk

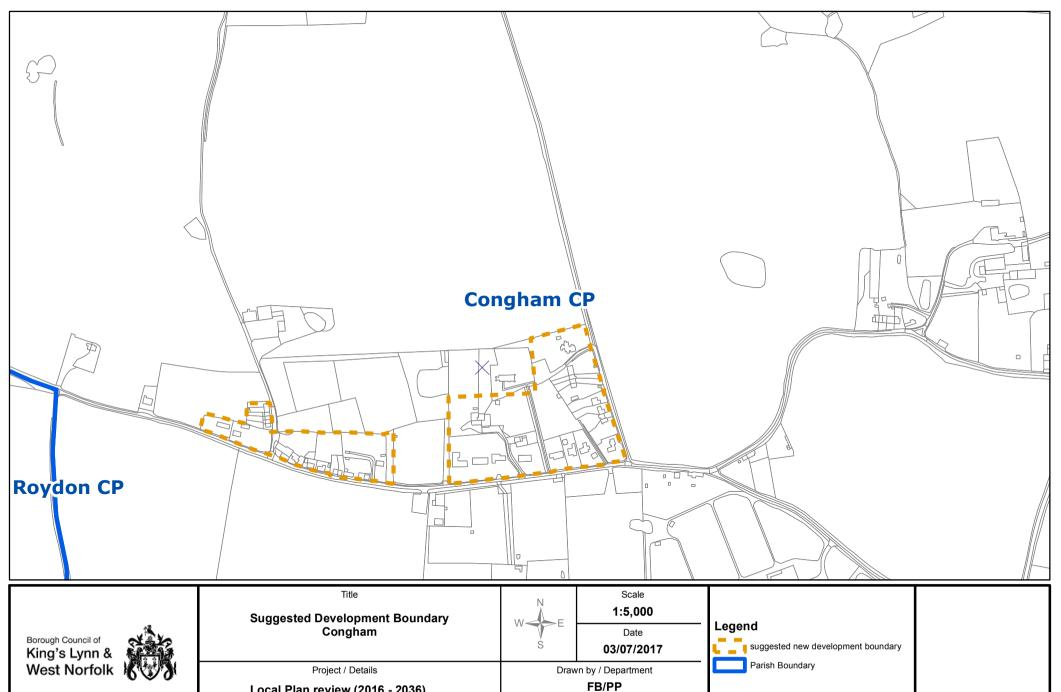
Tel. 01553 616200 Email: ldf@west-norfolk.gov.uk

Project / Details

Local Plan review (2016 - 2036) 'Smaller Villages and Hamlets **Boundary Suggestions'**

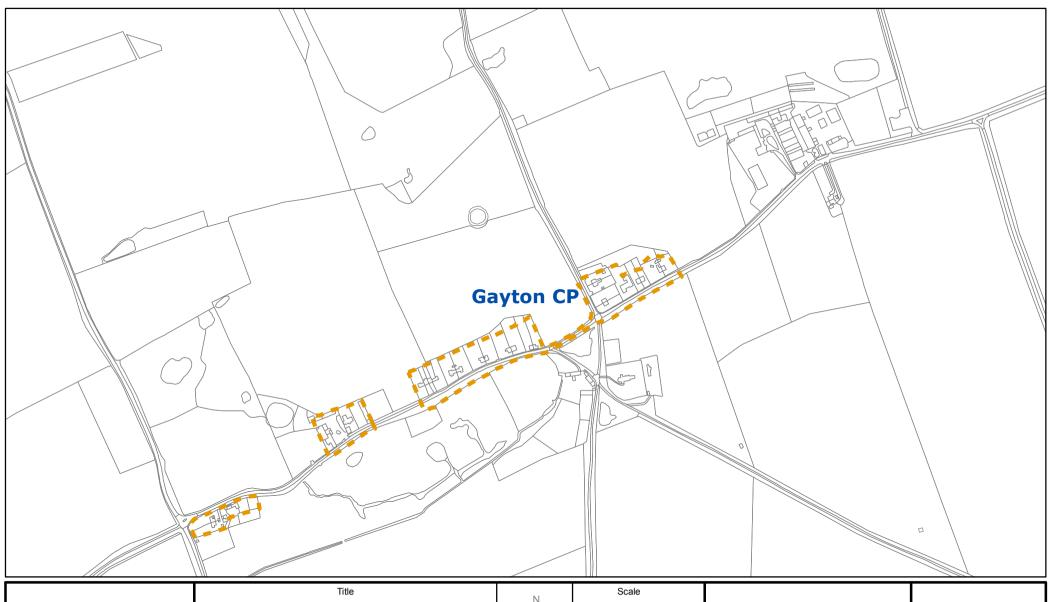
Drawn by / Department FB/PP

Drawing / Reference Number 004



Local Plan review (2016 - 2036) 'Smaller Villages and Hamlets Boundary Suggestions'

Drawing / Reference Number **005**





Suggested Development Boundary Gayton Thorpe

Project / Details

Local Plan review (2016 - 2036) 'Smaller Villages and Hamlets **Boundary Suggestions'**



1:6,000

Date 03/07/2017

Drawn by / Department

FB/PP

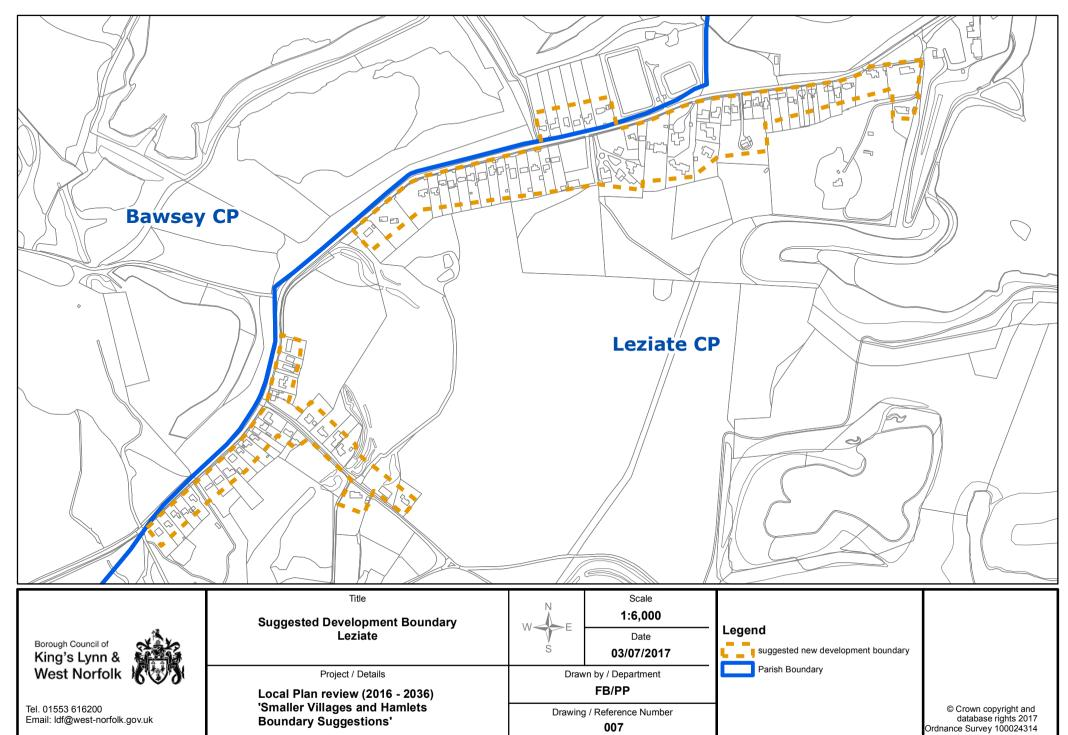
Drawing / Reference Number 006

Legend



suggested new development boundary

Parish Boundary

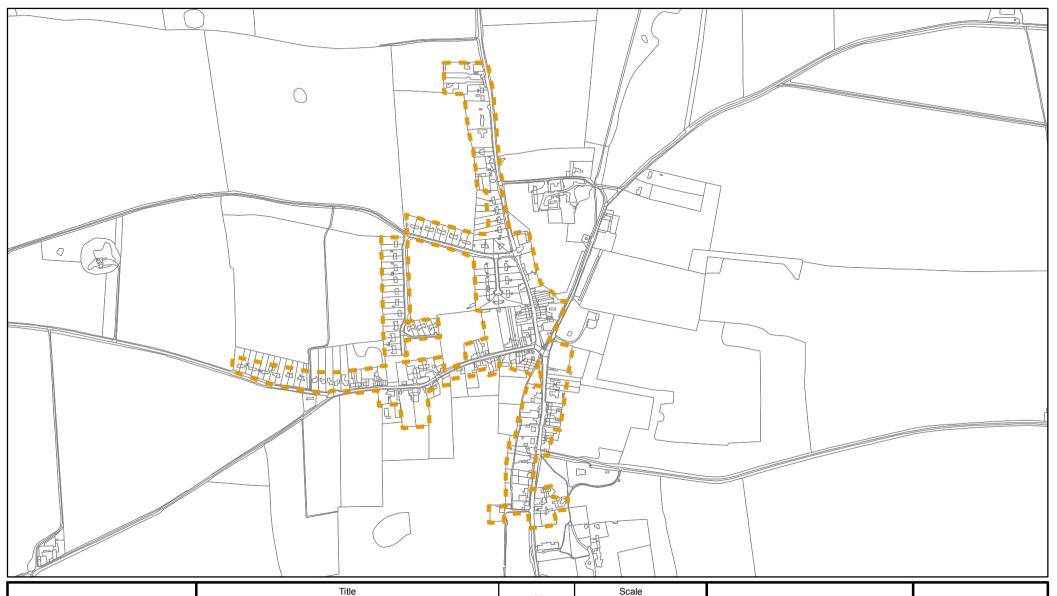


Drawing / Reference Number

007

Tel. 01553 616200 Email: ldf@west-norfolk.gov.uk

Boundary Suggestions'





Suggested Development Boundary North Creake

Project / Details

Local Plan review (2016 - 2036) 'Smaller Villages and Hamlets **Boundary Suggestions'**

1:8,000

Date 03/07/2017

Drawn by / Department FB/PP

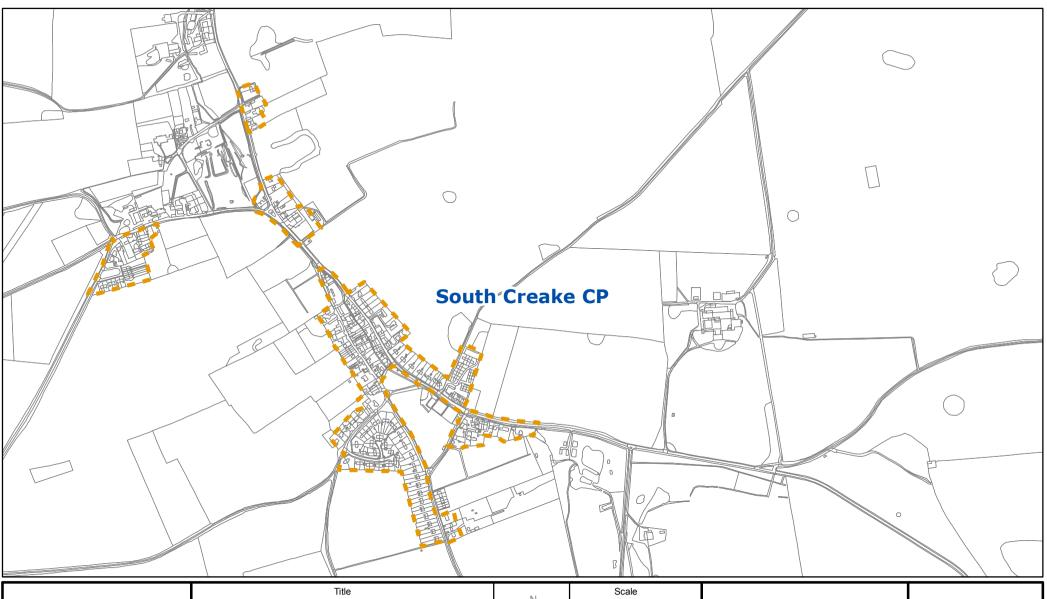
Drawing / Reference Number 800

Legend



suggested new development boundary

Parish Boundary





Suggested Development Boundary South Creake

Project / Details

Local Plan review (2016 - 2036) 'Smaller Villages and Hamlets **Boundary Suggestions'**



1:10,000

Date 03/07/2017

Drawn by / Department FB/PP

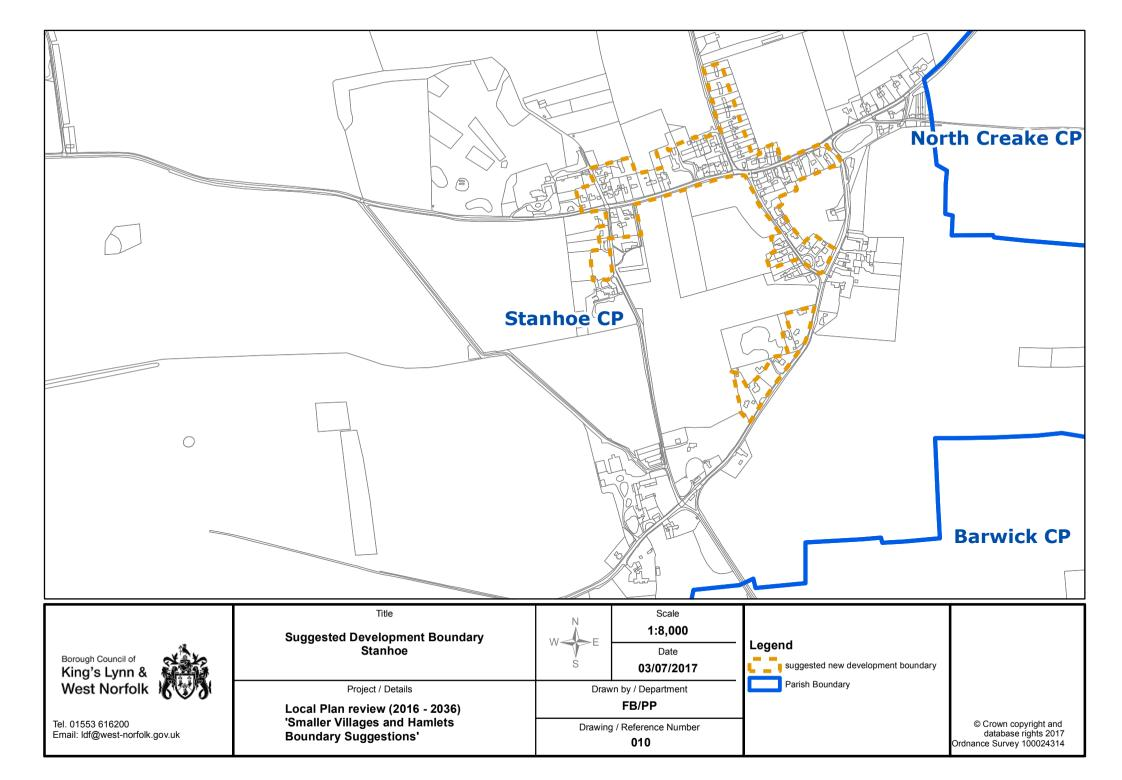
Drawing / Reference Number 009

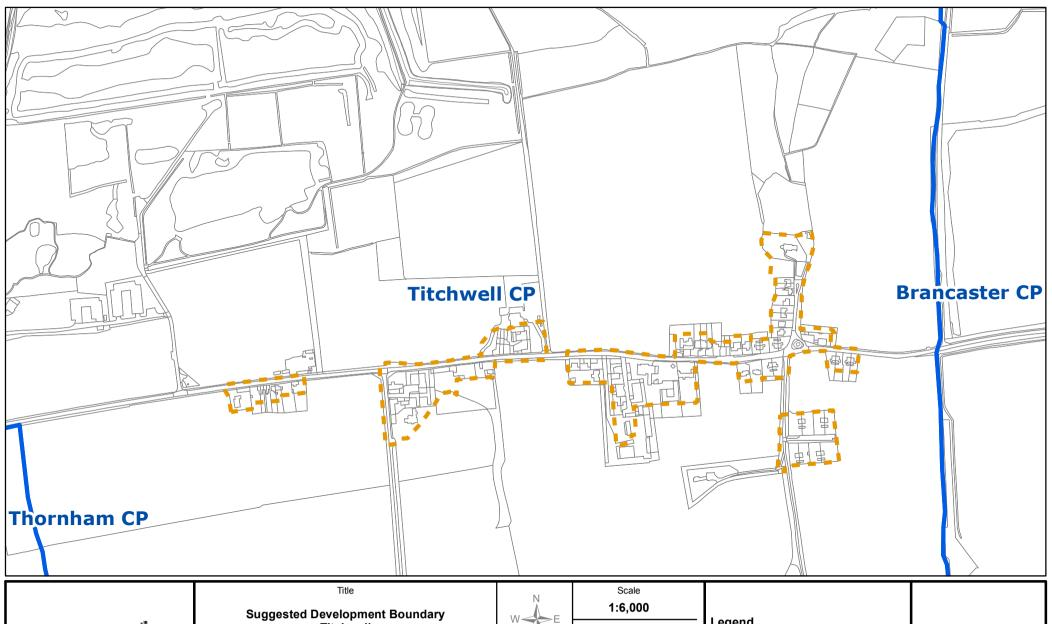
Legend



suggested new development boundary

Parish Boundary







Titchwell

Project / Details

Local Plan review (2016 - 2036) 'Smaller Villages and Hamlets **Boundary Suggestions'**



Date

04/07/2017

Drawn by / Department FB/PP

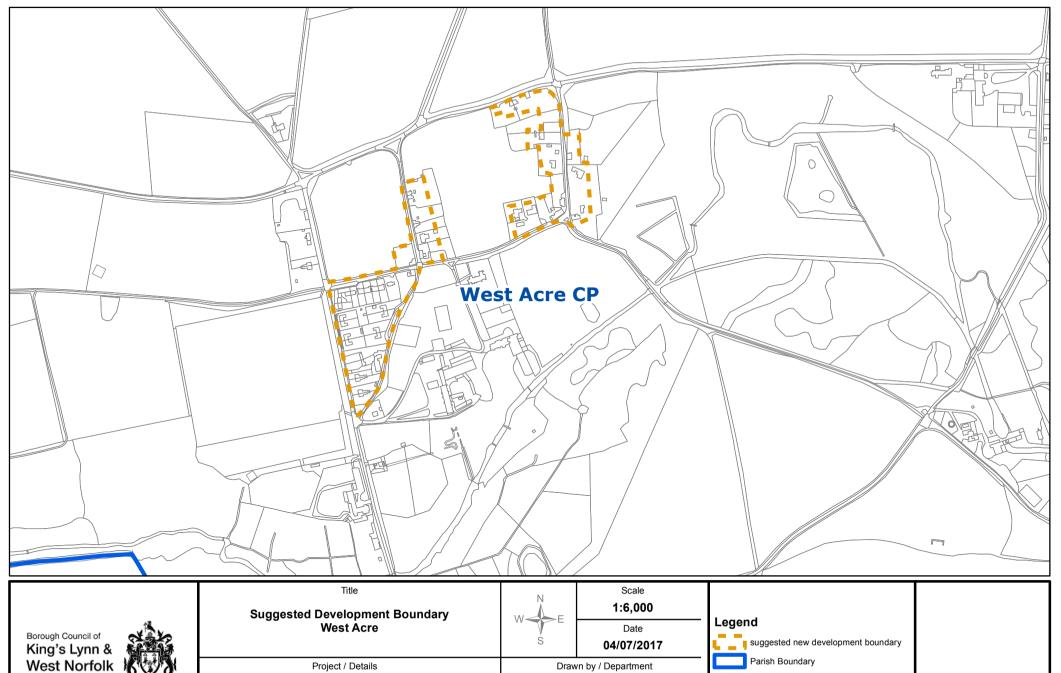
Drawing / Reference Number 011

Legend



suggested new development boundary

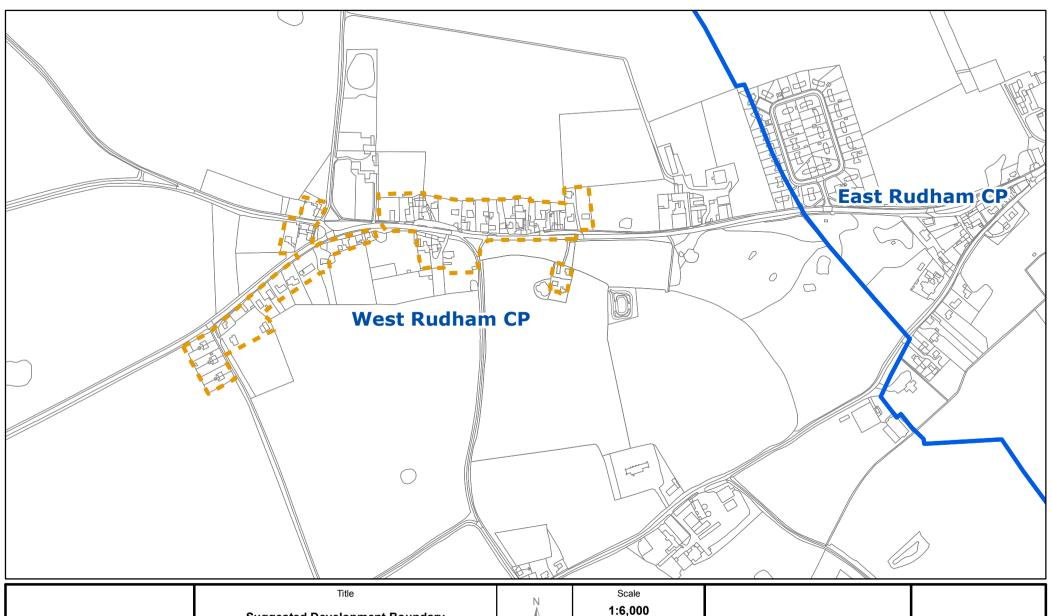
Parish Boundary



Local Plan review (2016 - 2036) 'Smaller Villages and Hamlets **Boundary Suggestions'**

FB/PP

Drawing / Reference Number 012





Suggested Development Boundary West Rudham

Project / Details

Local Plan review (2016 - 2036) 'Smaller Villages and Hamlets **Boundary Suggestions'**



Date

04/07/2017

Drawn by / Department FB/PP

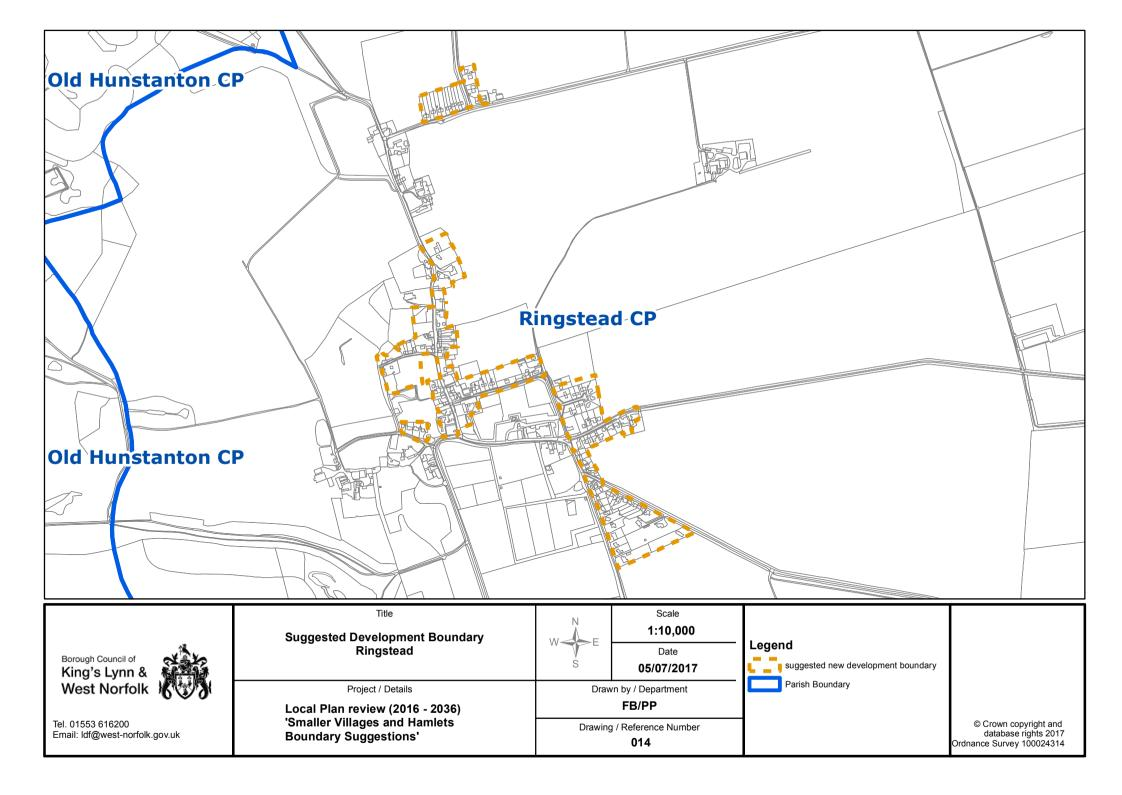
Drawing / Reference Number 013

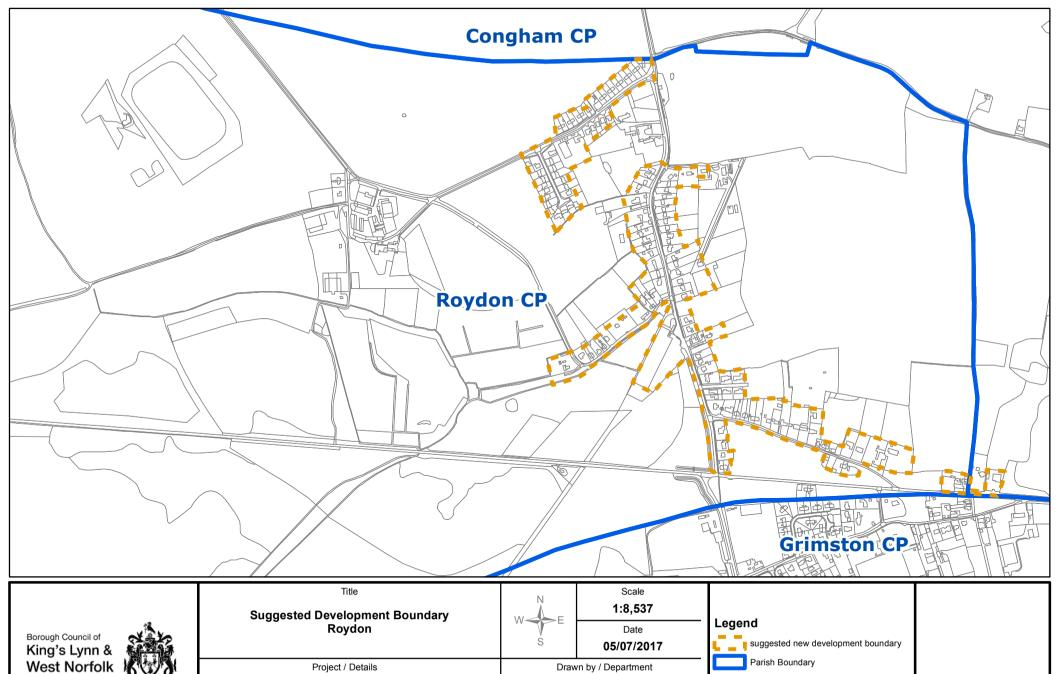
Legend



suggested new development boundary

Parish Boundary







Local Plan review (2016 - 2036) 'Smaller Villages and Hamlets **Boundary Suggestions'**

FB/PP

Drawing / Reference Number 015